
Appendix 1

Planning Application Form

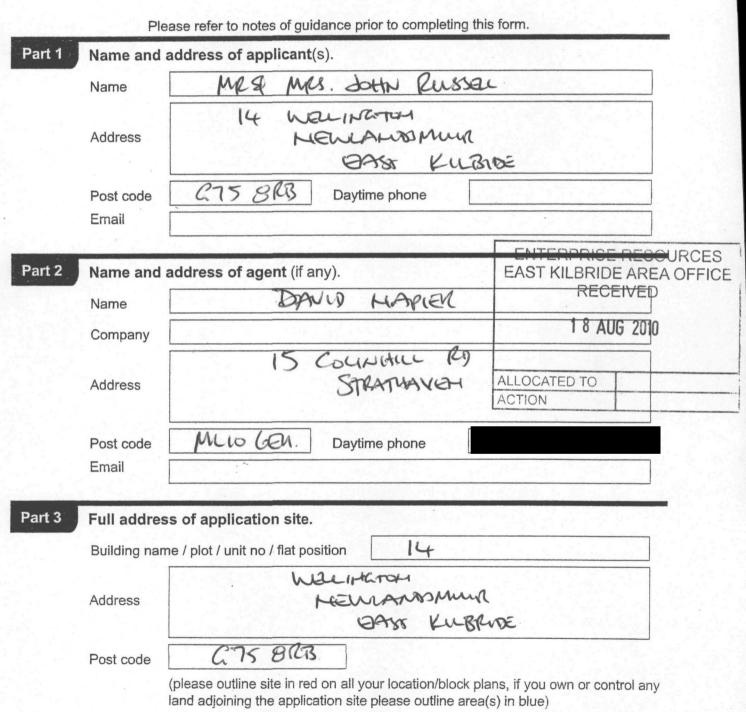
L160 -



Enterprise Resources

Householder planning application form

Town and Country Planning (Scotland) Act 1997 as amended by the Planning etc (Scotland) Act 2006 The Town and Country Planning (Development Management Procedure) (Scotland) Regulations 2008



Part 4 Description of pro	oposed development.	
	accurate, and detailed description of the storey extension to rear of dwellin	
SIN	ELE STONES EXTEN EXISTING House	5~~M
to	EXISTING House	
	a revised version of an applicat e last 12 months?	on which has been withdrawn
Yes No		
Part 6 Site area / floorsp	pace.	
(a) Gross area of a	application site (in hectares)	330m ² ha.
(b) Gross floorspa	ce of existing building (in square me	res) 53 m ² sq.m.
(c) Proposed addit	tional floorspace (in square metres)	16m ² sq.m.
Part 7 Materials (finishe	es: include colour and type).	see Note
Not applicable		
	Existing	Proposed
External walls	fenser	Rennar
Roof	CONCRETE TILES	CONCRETE TILES
Windows	Mar	Upre
Boundary treatment		
Part 8 Access and parki		
	sing a new altered vehicle access to e	or from a public road?
Yes If yes, please show explain the changes if there will be any ir	No vour drawings the position of any s you propose to make. You should a mpact on these.	existing, altered or new access and lso show existing footpaths and not
		lic rights of way or affecting any
(b) Are you propos public rights of acce	ss?	
(b) Are you propos public rights of acce Yes	No	
public rights of acce Yes If yes, please show of	ss?	affected areas and explain the

1 8 AUG 2010

	() it is a second birth working and a first second (second and	
•	(c) How many vehicle parking spaces (garaging and open parking) currently exist on the application site?	1 X GANARCIE
	 (d) How many vehicle parking spaces (garaging and open parking) do you propose on the site? (i.e. the total of existing and any new spaces or a reduced number of spaces) 	1x amaac
	Please show on your drawings the position of existing and pro identify if these are for the use of particular types of vehicles (coaches, HGV vehicles, etc.)	posed parking spaces and e.g. parking for disabled people
Part 9	Does the application relate to a listed building?	see Note
	Yes No Don't know	
Part 10	Does the application relate to a building within a cons	servation area?
	Yes No 🗹 Don't know	see Note
Part 11	Will the proposed development affect any trees?	see Note
	Yes No	
Part 12	If you have previously discussed this application wit provide the name of the officer and date of discussion	
	Name of officer DELAN KING Date	MARY ON JUNE 2010
Part 13	Planning service employee/Elected member interest.	
	Are you or is the applicant, or the applicant's spouse/partne planning service or an elected member of the planning authorit	
	Yes No	
	Or, are you/the applicant/the applicant's spouse or partner a cl	ose relative of a member of sta
		ose relative of a member of sta ority?
	Or, are you/the applicant/the applicant's spouse or partner a clin the planning service or elected member of the planning auth	ose relative of a member of sta ority?
	Or, are you/the applicant/the applicant's spouse or partner a clin the planning service or elected member of the planning auth Yes No	ose relative of a member of sta ority?
	Or, are you/the applicant/the applicant's spouse or partner a clin the planning service or elected member of the planning auth Yes No	ose relative of a member of sta ority?
	Or, are you/the applicant/the applicant's spouse or partner a clin the planning service or elected member of the planning auth Yes No	ose relative of a member of sta ority?
	Or, are you/the applicant/the applicant's spouse or partner a clin the planning service or elected member of the planning auth Yes No	ose relative of a member of sta ority?
	Or, are you/the applicant/the applicant's spouse or partner a clin the planning service or elected member of the planning auth Yes No	ose relative of a member of sta
	Or, are you/the applicant/the applicant's spouse or partner a clin the planning service or elected member of the planning auth Yes No	ose relative of a member of sta ority?
	Or, are you/the applicant/the applicant's spouse or partner a clin the planning service or elected member of the planning auth Yes No	ose relative of a member of sta ority?
	Or, are you/the applicant/the applicant's spouse or partner a clin the planning service or elected member of the planning auth Yes No	ose relative of a member of sta ority?

Part 14	Planning fee.			
	I enclose a fee of f $160 - +$	No fee is re	quired	4
Part 15	Any other information the applicant / ager of their application.	it wishes to submit	in support	
	additional information:]
		· · · · · · · · · · · · · · · · · · ·		
				: :
			· · · · · · · · · · · · · · · · · · ·	
		n an an Arrange An Angeler an Angeler an Arrange Martin an Angeler angeler an Arrange		
				· · ·
1		· · · · · · · · · · · · · · · · · · ·		
		1. 	8 AUG 2010	
				•
				· · .

					-	
		11	5			

Ownership certificate

see Note 7

Under Regulation 15 of the Town and Country Planning (Development Management Procedure) (Scotland) Regulations 2008

If you do not own all the land relating to the application, then you must notify all owners 21 days before submitting this application.

I certify that 21 days before the date of this application that:

The applicant owned all the land relating to the application. (tick one box only)

OR

The applicant has notified every other person who was the owner of the land of the submission of this planning application. Those notified as the owner/part owner of the site are listed below.

Name of owner(s)	Address(es)	Date notified

I further certify that 21 days before the date of this application that:

(tick one box only)

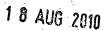
3 7

OR

None of the land relating to the application relates to or formed part of an agricultural holding.

The land forms part of an agricultural holding and the applicant has notified every person who was an agricultural tenant. Those notified as an agricultural tenant are listed below.

Name of tenant(s)	Address(es)	Date notified



I am unable to issue a certificate in accordance with either A or B above.

I have been unable to serve notice on all persons who, 21 days before the date of this application, were either an owner or agricultural tenant with an interest in the land. I have been able to notify the following:

Name of owner(s) / tenant(s)	Address(es)	Date notified

2. I have taken reasonable steps, as listed below, to identify the names and addresses of the other owners and agricultural tenants, but have been unable to do so:

N.B. If you cannot serve notice on all persons because you do not know who owns the application site, or part of it, or who is an agricultural tenant, then you should contact the appropriate area office to obtain the relevant notice that you will need to complete and publish in a local newspaper.

Checklist

To allow us to register your application and avoid unnecessary delays, please ensure that you have submitted the following information :-

Documentation



1.

Fully completed, signed and dated application form.



Completion of ownership certificate confirming who owns the land and advising of any other owners who have been notified.

Fees

Correct fee enclosed - checked against scale of fees.

Plans

Householder applications - four full sets of plans

1 8 AUG 2010

Each set of plans includes:-

Location plan at scale of 1:2500 or 1:1250 (or 1: 10000 if in rural area). Site clearly outlined in red and any other land owned by the applicant outlined in blue.



Site plan at a scale of 1:500.

Scaled floor plan(s) (not required for applications in principle applications).

Scaled elevation plan(s) (not required for applications in principle applications).

If any plan is larger than A3 size, it would assist if you could also provide one set of correctly scaled A3 size copies of the plan. This assists with speeding up the consultation process.

Declaration

I hereby certify that the information given by me in this form is true and accurate to the best of my knowledge.

Signature of applicant/ agent* (Delete as appropriate)

	-		
	n	2	fo
	$\boldsymbol{\nu}$	a	10

16/8/10

Note: It should be understood that planning permission **does not** exempt you from the need to obtain any other permission which may be necessary under other legislation or regulations including The Building (Scotland) Acts, The Town and Country Planning (Listed Buildings and Buildings in Conservation Areas) (Scotland) Act 1997, or the Town and Country Planning (Control of Advertisements) (Scotland) Regulations 1984. If in doubt please contact the appropriate area office on 08457 406080.

Data Protection Act 1998

In terms of the Town and Country Planning (Scotland) Act 1997, the Council is required to maintain a public register of specified information relating to planning applications which are submitted. The Council is required to make that register available for public inspection. In addition, the Council is required to make some of that information available to Community Councils in the form of a published weekly list of planning applications received. This weekly list is also available for sale to private individuals and companies. Accordingly, by submitting this application you are consenting to the processing of the relevant data under the terms of the Data Protection Act 1998 and to the inclusion of the data in the public register and the publicly available weekly list. If you do not wish to be included in the weekly list for public sale, please tick here.

Please note that when you submit a planning application, the information will appear on the planning register and the completed forms and any associated documentation will also be published on the Council's website. Personal telephone numbers, e-mail addresses and signatures will not be made public.

	For of	ficial use only:		
App. No.:	Date of Receipt:	Receipt No .:	Fee Paid:	
	18.8.10			