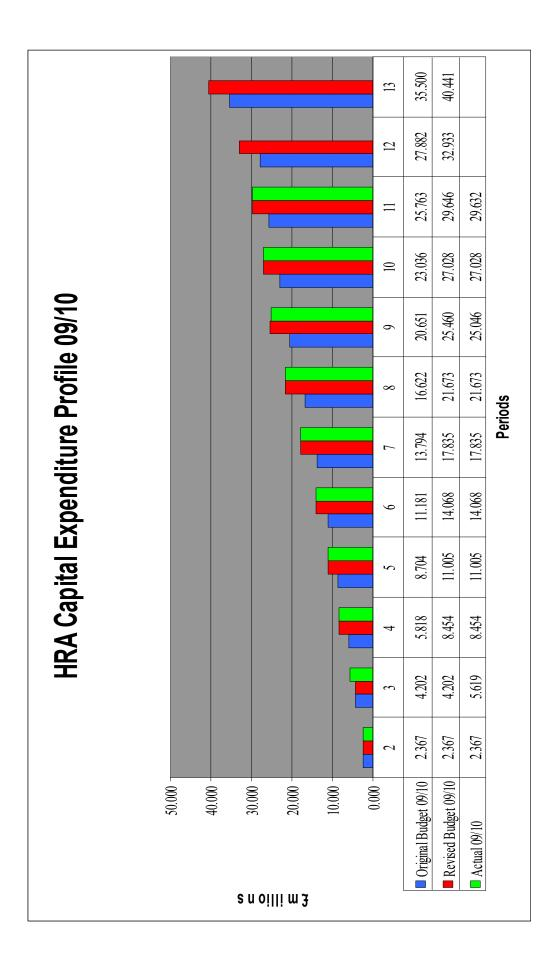
			Appendix A
South Lanari	sshire Council		
Housing Cap As at 22 Janu	ital Programme 2009/10 uary 2010		
		£000's	£000's
Anticipated Ca	apital Expenditure 2009/10 and Projected Outturn 2009/10		
2008/09 Carry	Forward plus New Projects Approved in 2009/10		40,441
Estimated Fin	ancing Position 2009/10		
1. 2. 3. 4. 5.	Capital Receipts – House Sales Capital Receipts – Land Sales Borrowing Capital Financed from Current Revenue Specific Grant	4,170 1,700 23,154 11,075 342	<u>40,441</u>
Actual Expend	diture to 22 January 2010		
Carry Forward	d plus New Projects		29,632
Actual Financ	ing Position to 22 January 2010		
1. 2. 3. 4. 5.	Capital Receipts – House Sales Capital Receipts – Land Sales Borrowing Capital Financed from Current Revenue Specific Grant	4,677 268 12,754 11,075 858	20 632

29,632

Appendix A



### **HOUSING CAPITAL PROGRAMME 2009/10**

#### **EXECUTIVE SUMMARY**

#### PERIOD 11 ENDED 22 JANUARY 2010

## **Expenditure Periods**

Number of Projects	1	2	3	4	5	6	7	8	9	10	11	12	13
Carried Forward from 2008/09 Programme	-	50	31	32	29	24	24	27	27	22	18		
Approved from 2009/10 Programme	_	266	280	285	294	296	298	301	328	331	337		
Total Projects Currently Reported	=	316	311	317	323	320	322	328	355	353	355		
Programme Status Projects Complete	-	213	228	232	237	245	248	249	253	259	262		
Projects on Programme	-	97	75	77	77	62	60	66	94	82	81		
Projects Behind Programme	-	3	5	5	5	6	6	4	2	4	4		
Projects Altered Brief / Programme	-	3	3	3	4	7	7	7	3	4	3		
Projects Held	=	<u>-</u> 316	311	317	323	320	1 322	2 328	3 355		5 355		
	_	010	011	017	020	020	<u> </u>	020	000	000	000		
<u>Project Status</u> Design Feasibility	-	44	39	42	35	31	23	26	52	53	51		
Sketch Design	-	-	-	-	-	-	-	-	-	-	-		
Detailed Design	-	2	1	1	3	2	7	3	-	-	-		
Production Information	-	10	14	13	6	8	7	11	13	11	8		
Tendering	-	13	10	8	14	10	12	10	10	8	8		
On Site	-	34	19	21	28	24	25	29	27	22	26		
Complete	<u>-</u>	213 316	228 311	232 317		245 320	248 322	249 328	253 355	259 353			

# Housing Capital Programme 2009/10 Period 11 Variance Explanations

Project Name Package 62, East Kilbride External Fabrics	<u>Status</u> Behind	Variance Explanation Delays experienced due to asbestos issues. The project is now due to commence on 1 March 2010.
Birkenshaw, Larkhall – Kitchens and Bathrooms	Behind	Site start delayed due to works overrunning on the previous site at Calderwood. The project is now due to commence on 1 March 2010.
Door and Window Contract	Behind	Project is progressing behind schedule due to delays in appointing a successful contractor, however works have now commenced.
Disability Discrimination Act (DDA) Works	Behind	Delays experienced due to the recent bad weather conditions.

## General Services Capital Programme 2009/10 as at Period 11 – 22 January 2010

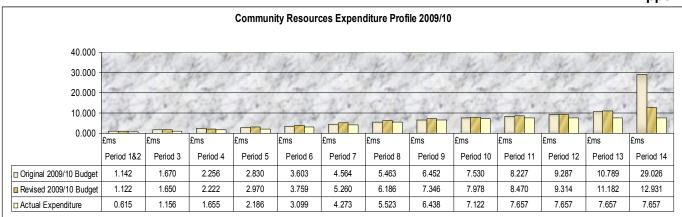
Resource Name	Annual Budget £000	C/Fwd & Slippage B/F £000	Total Original Budget £000	Agreed Adjs £000	Net Movement £000	Total Budget £000	Estimate to Date £000	Actual £000
Community Resource Environmental Facs & Culture Land & Fleet SL Leisure Support Services	s 0 1,130 0 3,328 10,987	0 478 268 6,445 6,390	0 1,608 268 9,773 17,377	40 461 270 2,068 (973)	0 (1,076) 0 (4,626) (12,259)	40 993 538 7,215 4,145	0 488 332 5,217 2,433	0 453 318 5,156 1,730
Resource Total	15,445	13,581	29,026	1,866	(17,961)	12,931	8,470	7,657
Corporate Resources Office Accom	0	759	759	214	470	1,443	793	679
Resource Total	0	759	759	214	470	1,443	793	679
Education Resources Disabled Access Other School Refurb ICT	0 0 83,800 1,400	59 (155) 29,487 70	59 (155) 113,287 1,470	(59) 1,949 3,437 0	0 0 (29,132) 0	0 1,794 87,592 1,470	0 1,049 56,393 413	0 1,345 50,847 436
Resource Total	85,200	29,461	114,661	5,327	(29,132)	90,856	57,855	52,628
Enterprise Resources Planning Regeneration Roads	100 2,781 14,724	698 5,239 641	798 8,020 15,365	(200) 4,520 2,783	(200) (1,910) 1,650	398 10,630 19,798	371 7,660 13,814	280 4,709 13,740
Resource Total	17,605	6,578	24,183	7,103	(460)	30,826	21,845	18,729
Finance & IT Resource Finance Services IT Services	e <u>es</u> 0 222	86 951	86 1,173	0 344	(51) 0	35 1,517	35 1,295	5 1,166
Resource Total	222	1,037	1,259	344	(51)	1,552	1,330	1,171
H & T Resources Improve Grants Tech Services	0	0 1,740	0 1,740	5,971 479	0 (1,170)	5,971 1,049	3,948 588	3,798 72
Resource Total	0	1,740	1,740	6,450	(1,170)	7,020	4,536	3,870
Social Work Resource Social Work	<u>es</u> 5,446	3,061	8,507	0	(2,923)	5,584	4,260	4,051
Resource Total	5,446	3,061	8,507	0	(2,923)	5,584	4,260	4,051
Overall Total	123,918	56,217	180,135	21,304	(51,227)	150,212	99,089	88,785

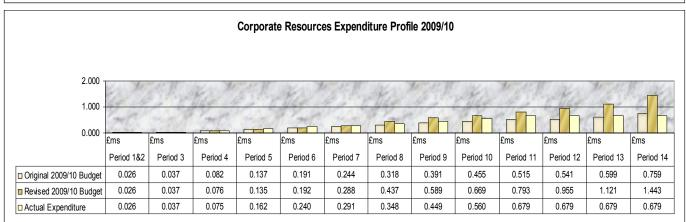
## General Services Capital Programme 2009/10 As at Period 11 – 22 January 2010

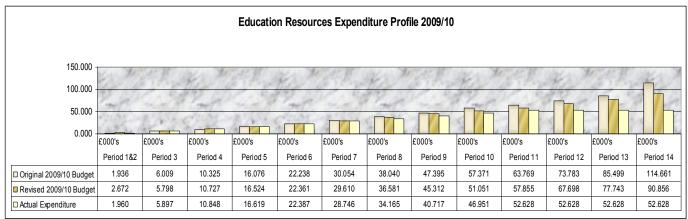
	2009-10 Original Estimate inc C/F	2009-10 Revised Budget	2009-10 Budget to 22/01/10	2009-10 Actual to 22/01/10
Expenditure	£m	£m	£m	£m
General Fund Programme	180.135	150.212	99.089	88.785
Income	2009-10 Budget £m	2009-10 Funding Adjustments £m	2009-10 Revised Budget £m	2009-10 Actual to 22/01/10 £m
Core Borrowing funded in Revenue Support Grant	16.027	0.000	16.027	16.027
Prudential Borrowing Contribution from Fairer Scotland Fund Heritage Lottery/ Sportscotland Grant European Regional Development Fund Planning Gain Partners (Including SPT, Historic Scotland, ADAT, Clyde Gateway URC, Rutherglen	104.204 1.396 0.495 0.123 0.118 1.205	(28.033) 0.625 0.283 0.080 (0.058) 4.303	76.171 2.021 0.778 0.203 0.060 5.508	76.171 1.149 0.544 0.000 0.060 3.783
Common Good) Scottish Government: - School Buildings Improvement Fund - Contaminated Land - Efficiency and Reform - Information & Communication Technology	6.000 0.281 0.222 0.900	0.000 0.000 0.000 0.000	6.000 0.281 0.222 0.900	6.000 0.281 0.222 0.900
<ul> <li>Cycling, Walking and Safer Streets</li> <li>Capital Grant</li> <li>Acceleration of Capital Grant for Udston Primary</li> </ul>	0.544 6.994 4.950	0.000 0.000 0.000	0.544 6.994 4.950	0.000 6.994 2.881
<ul> <li>Vacant and Derelict Land</li> <li>Gypsy Travellers</li> <li>Zero Waste Fund</li> <li>Countryside Ranger Service</li> <li>Private Housing Scheme of</li> </ul>	0.000 0.000 0.000 0.000 0.000	2.422 0.079 0.240 0.017 4.771	2.422 0.079 0.240 0.017 4.771	2.712 0.036 0.000 0.000 3.578
Assistance Capital Receipts Capital Financed From Revenue Specific Reserves Repairs and Renewals Fund	17.476 0.261 0.785 18.154	1.542 (0.141) 1.398 (17.451)	19.018 0.120 2.183 0.703	10.840 0.099 2.183 0.703
TOTAL FUNDING	180.135	(29.923)	150.212	135.163

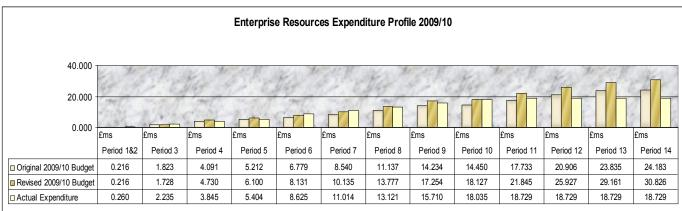
■ Revised 2009/10 Budget Original 2009/10 Budget ☐ Actual Expenditure Period 14 180.135 150.212 88.785 Period 13 129.220 132.749 88.785 £mg Period 12 111.142 115.869 88.785 £ms Period 11 96.121 99.089 88.785 Period 10 2009/10 Capital Expenditure Profile 84.903 86.878 80.874 £mg Period 9 72.924 78.374 70.597 Ems Period 8 58.611 63.649 59.548 £ms Period 7 46.229 49.827 49.660 £ms Period 6 34.864 37.441 38.549 Period 5 25.810 28.211 27.737 £ms Period 4 17.840 18.157 19.534 £ms Period 3 10.129 10.179 9.995 £ms Period 1&2 3.552 4.269 3.094 Original 2009/10 Budget Revised 2009/10 Budget 200.000 180.000 160.000 140.000 120.000 80.000 60.000 40.000 20.000 0.000 □ Actual Expenditure

#### **Appendix C**

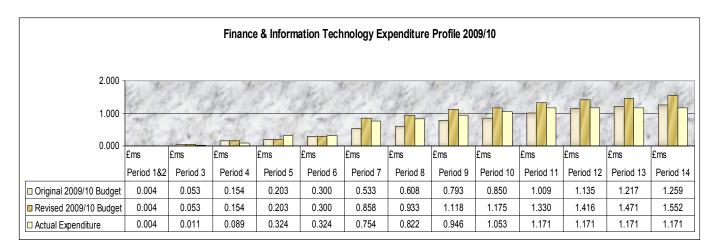


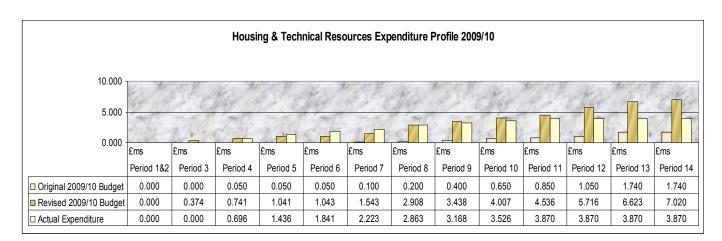


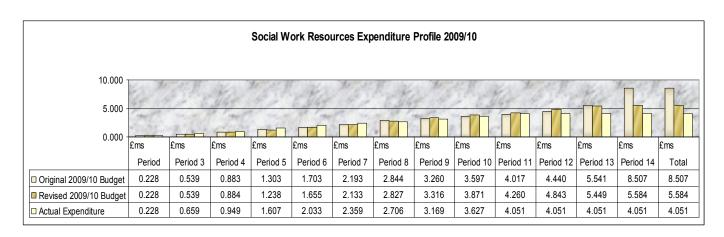




#### Appendix C







#### **GENERAL FUND CAPITAL PROGRAMME 2009/10**

#### **BUILD EXECUTIVE SUMMARY**

#### PERIOD 11 ENDED 22 JANUARY 2010

Expenditure Periods
---------------------

						_	-							
	1	2	3	4	5	6	7	8	9	10	11	12	13	
Projects Complete	-	123	115	108	110	112	111	112	116	120	122			
Projects on Programme	-	109	119	146	144	153	157	153	158	157	157			
Projects Behind Programme	-	1	1	2	3	3	5	2	1	1	6			
Projects Altered	-	5	2	2	2	4	3	7	7	6	6			
Projects Held	<u>-</u>	27 265	19 256	15 273	24 283	23 295	21 297	22 296	23 305	22 306	23 314			
Project Status														
Design Feasibility	-	96	98	125	132	142	138	125	128	127	129			
Sketch Design	-	5	3	1	2	1	1	1	-	-	-			
Detailed Design	-	6	4	4	5	5	3	2	2	2	3			
Production Information	-	2	3	3	3	4	10	10	8	8	8			
Tendering	-	10	5	3	4	4	8	14	14	11	7			
On Site	-	23	28	29	27	27	26	32	37	38	45			
Complete	<u>-</u>	123 265	115 256	108 273	110 283	112 295	111 297	112 296	116 305	120 306	122 314			

#### Non Housing Capital Programme Period 11 Variance Explanations

Project Name St Athanasius Primary	<u>Status</u> Behind	Variance Explanation Project is progressing behind programme due to a delay in the completion of external works.
Stonehouse Community Facility	Behind	Delays have been experienced due to ongoing planning issues.
The Fountain – Rot Works	Behind	Delays have been experienced in advanced works, however the overall project is still on programme.
St Charles Primary	Behind	Delays have been experienced following issues surrounding the transfer of land.
Crawfordjohn Primary	Behind	Project has been delayed following the requirement for further site investigation works to be carried out.
Auchinraith Primary	Behind	Delays have been experienced following the recent bad weather.

#### **GENERAL SERVICES CAPITAL PROGRAMME 2009/10**

#### **NON BUILDING EXECUTIVE SUMMARY**

#### PERIOD 11 ENDED 22 JANUARY 2010

					<u>E</u>	xpen	ditur	e Pei	<u>riods</u>				
	1	2	3	4	5	6	7	8	9	10	11	12	13
Number of Projects													
Carried Forward 08/09 Programme	-	-	43	43	43	43	43	43	43	43	43	-	-
Approved from 09/10 Programme	-	-	5	5	9	18	19	17	17	16	16	-	-
Total Projects Currently Reported	_	-	48	48	52	61	62	60	60	59	59	-	<u>-</u>
Programme Status													
Projects Completed	-	-	0	1	2	4	5	8	8	9	10	-	-
Projects Ahead of Programme	-	-	10	13	17	19	19	16	15	15	13	-	-
Projects on Programme	-	-	35	29	26	30	26	17	16	15	11	-	-
Projects Behind Programme	-	-	3	5	7	8	12	19	21	20	25	-	-
Projects, Altered Brief/Programme	-	-	-	-	-	-	-	-	-	-	-	-	-
		-	48	48	52	61	62	60	60	59	59	-	

# General Services Capital Programme 2009/10 Non-Housing Summary - Project Status Period 11 – 22 January 2010

Type	Reference	Project	<u>Status</u>
C/F	COM081	SLL Refurbishment Programme	Ahead of Programme
C/F	COM149	Refurbishment Programme XMD01-20	Ahead of Programme
NEW	COM191	Parks & Play / Project Design and Development	Ahead of Programme
C/F	COM210	Greenspace	Ahead of Programme
NEW	COM247	Dunedin Recreation Area	Ahead of Programme
C/F	EDU106	ICT Solutions for Learning	Ahead of Programme
C/F	EDU160	Secondary Schools Loose Furniture	Ahead of Programme
C/F	ENT149	Contaminated Land	Ahead of Programme
C/F	ENT301	Langlands West Development	Ahead of Programme
C/F	ENT340	Community Regeneration Partnership	Ahead of Programme
C/F	FIT016	Corporate Land and Property Programme	Ahead of Programme
C/F	FIT023	Caird Centre Upgrade	Ahead of Programme
C/F	FIT024	Almada Street Farm Upgrade	Ahead of Programme
C/F	COM072	Crematorium Development	Behind Programme
C/F	COM075	IT Strategy	Behind Programme
C/F	COM151	Woodlands Investment Programme	Behind Programme
C/F	COM160	Halls Improvement	Behind Programme
NEW	COM250	St Andrew's and St Bride's High School Sports Pitch	Behind Programme
NEW	COM254	Law Community Playpark	Behind Programme
C/F	ENT189	Clyde Gateway Support - Acquisition of Adjoining	Behind Programme
0/1	LIVITOO	Land	Definite 1 Togramme
C/F	ENT205	Property Development Initiative	Behind Programme
C/F	ENT307	Vacant and Derelict Land	Behind Programme
C/F	ENT310	East Kilbride Masterplan	Behind Programme
C/F	ENT311	Peacock Cross	Behind Programme
C/F	ENT314	Clyde Gateway	Behind Programme
C/F	ENT320	Historic Regeneration Fund - Leadhill CARS	Behind Programme
NEW	ENT323	Small Business Property Infrastructure Development	Behind Programme
C/F	ENT326	Town and Village Centres - Lesmahagow	Behind Programme
C/F	ENT327	Town and Village Centres - Rural Villages	Behind Programme
NEW	ENT347	Rural Investment Plan	Behind Programme
NEW	ENT354	Cambuslang Park	Behind Programme
C/F	FIT011	New FMS Modules and Systems Development	Behind Programme
C/F	FIT015	Customer Relations Management inc CSC	Behind Programme
C/F	FIT017	Implementation of Web Based Purchase	Behind Programme
C/F	FIT027	Efficiency and Reform Funding	Behind Programme
NEW	HTR31	Environmental Improvements	Behind Programme
NEW	HTR41	Procurement of Homeless Accommodation	Behind Programme
NEW	HTR45	Private Housing Scheme of Assistance	Behind Programme
C/F	COM063	Castlebank Park	On Programme
C/F	COM162	Landfill Tax Programme	On Programme

<u>Type</u>	<u>Reference</u>	<u>Project</u>	<u>Status</u>
C/F	COM202	Planning Gain Projects	On Programme
C/F	COM219	Hareleeshill Sports Pitch	On Programme
NEW	COM255	Murray Mortuary Chapel	On Programme
NEW	COM256	Air Quality Signage Project	On Programme
NEW	COM257	Planning Gain - Hagholm Road, Clegham	On Programme
NEW	COM258	Planning Gain - Grange Road, Pettinain	On Programme
C/F	ENT127	M74 Extension	On Programme
C/F	ENT325	Town and Village Centres - Larkhall	On Programme
C/F	HTR40	Sundry Debtors System Replacement	On Programme
C/F	COM155	Lanark Racecourse Outdoor Sports	Project Complete
C/F	COM193	Indoor Training Facility	Project Complete
C/F	COM208	Country Parks Parent XMP01-03	Project Complete
C/F	COM220	Clyde Walkway	Project Complete
C/F	COM237	Forth Pitches	Project Complete
NEW	COM246	Zero Waste Fund	Project Complete
C/F	ENT141	EK Town Centre	Project Complete
C/F	ENT324	Town and Village Centres - Lanark Phase 2	Project Complete
C/F	ENT328	Rural Development Action Plan	Project Complete
NEW	FIT028	EDRMS System	Project Complete

# **General Services Capital Programme 2009/10 Non-Housing Summary - Variance Explanations**

Project Name	<u>Status</u>	Variance Explanation
Crematorium Development	Behind	Current underspend is the result of a phasing issue.
IT Strategy	Behind	Profiled spend still to be confirmed. No overspend is anticipated.
Woodlands Investment Programme	Behind	Current underspend is the result of a phasing issue.
Halls Improvement	Behind	Project has been delayed as a programme of works has still to be identified.
St Andrew's and St Bride's High School Sports Pitch	Behind	The project has been delayed following the requirement for additional survey works to be carried out before the project can be progressed.
Law Community Playpark	Behind	Expenditure is behind profile due to ongoing efforts to secure additional external funding.
Clyde Gateway Support - Acquisition of Adjoining Land	Behind	Current underspend is the result of a phasing issue.
Property Development Initiative	Behind	Current underspend is the result of a phasing issue.
Vacant and Derelict Land	Behind	Current underspend is due to a delay in completing the acquisiton of a property at Mill Road, Hamilton.
East Kilbride Masterplan	Behind	A small budget allocation was carried forward from 2008/09 to fund early design works. Current underspend is the result of a phasing issue.
Peacock Cross	Behind	Expenditure is behind profile due to payments in relation to the Compulsory Purchase Order being made in two instalments rather than one and subsequent timing differences as a result of the revised payment method.
Clyde Gateway	Behind	Current underspend is the result of a delay in receiving invoices for works at Rutherglen Station.
Historic Regeneration Fund - Leadhill CARS	Behind	Current underspend is the result of a phasing issue.

Project Name Small Business Property Infrastructure Development	Status Behind	Variance Explanation Current underpsend is due to expenditure being delayed pending the results of ERDF bids at Biggar, Clydesmill, Hamilton and Rutherglen. It is unlikely that the projects will commence until next financial year.
Town and Village Centres - Lesmahagow	Behind	Current underspend is the result of a phasing issue.
Town and Village Centres - Rural Villages	Behind	Current underspend is due to a delay in making the retention payment due to outstanding snagging items.
Rural Investment Plan	Behind	Current underspend is due to works progressing behind schedule.
Cambuslang Park	Behind	Current underspend is the result of a phasing issue.
New FMS Modules and Systems Development	Behind	Current underspend is the result of a phasing issue.
Customer Relations Management inc CSC	Behind	Current underspend is the result of a phasing issue.
Implementation of Web Based Purchase	Behind	Current underspend is the result of a phasing issue.
Efficiency and Reform Funding	Behind	Current underspend is the result of a delay in purchasing equipment for the Caird Data Centre.
Environmental Improvements	Behind	Current underspend is due to a delay in receiving invoices.
Procurement of Homeless Accommodation	Behind	Current underspend is due to the ongoing investigation into the procurement of homeless accommodation which will continue to progress during 2009/10. A number of projects are currently being considered including the upgrade of Eva Burrows House.
Private Housing Scheme of Assistance	Behind	Current underspend is the result of a phasing issue.

#### **GENERAL FUND CAPITAL PROGRAMME**

#### **ROADS EXECUTIVE SUMMARY**

#### PERIOD 11 ENDED 22 JANUARY 2010

#### **Payment Periods**

						<u>Pa</u>	ymem	Perio	<u>us</u>					
		1	2	3	4	5	6	7	8	9	10	11	12	13
Number of Projects														
Total Projects Currently Reported					167	167	168	174	183	183	193	193		
Programme Status														
Projects Complete					39	44	55	77	100	100	124	136		
Projects on Programme					126	122	112	96	80	80	64	49		
Projects behind Programme					2	0	1	0	0	0	1	2		
Projects, Altered Brief / Programme	е				0	1	0	1	1	1	1	3		
Projects Held					0	0	0	0	2	2	3	3		
<u></u>		-	-	-	167	167	168	174	183	183	193	193		
Project Status														
Briefing					95	93	73	61	54	54	39	30		
Production Information					8	8	12	9	10	10	10	9		
Billing					0	0	0	0	0	0	0	0		
Tendering					0	0	0	0	0	0	0	0		
On Site					25	22	28	27	19	19	20	18		
Complete					39	44	55	77	100	100	124	136		
_	-	-	-	-	167	167	168	174	183	183	193	193		

## Appendix F

		PRO	JECT S	STAT	JS		PF	ROGR	AMMI	E STAT	US
Project Title	Briefing / Programme	Production Information	Billing	Tendering	On Site	Complete	Projects Complete	Projects on Programme	Projects Behind Programme	Projects altered Brief / Programme	Projects Held
ROADS / FOOTWAYS INVESTMENT PLAN											
Clydesale Area											
Roads											
B7056 Crossford – Braidwood						1	1				
Clyde Street						1	1				
B7086 Boghead – Deadwaters						1	1				
B7086 Kirkmuirhill – Auchenheath						1	1				
B7018 Eastwood Road						1	1				
B7078 Carlisle Road/Eastwood Road						1	1				
A721 Harelaw – Columbie						1	1				
A73 Millhill						1	1				
A706 Harelaw – Forth						1	1				
A70 Lang Whang						1	1				
B7016 / A70 Woodend						1	1				
Biggarshields Road						1	1				
Overfingland area						1	1				
Coronation Street/Woodside Road						1	1				
Burns Road, Knoweback, Hawthornedene						1	1				
Violet Bank, Dormiston Road						1	1				
Honeybank						1	1				
A73 Glamis Avenue – Castlebank Road						1	1				
Carmichael Street						1	1				
Park Ave/Moss Rd/Ardgowan Cres/Cardean Crt/St Charles St						1	1				
Climpy Rd, Whaupmill, Merlindale						1	1				
A70 Lanark Road						1	1				
A721 / Caldwell Terrace						1	1				

		PRO	JECT S	STAT	us		PI	ROGR	RAMM	E STAT	US
Project Title	Briefing / Programme	Production Information	Billing	Tendering	On Site	Complete	Projects Complete	Projects on Programme	Projects Behind Programme	Projects altered Brief / Programme	Projects Held
South Vennel						1	1				
Biggar Mill Road						1	1				
View Park						1	1				
Footways											
A73 Underbank	1										1
Muir Street, Law						1	1				
Rutherglen Area											
Roads											
Bridge Street, Cambuslang						1	1				
A749 EK Road (Northbound)						1	1				
Hamilton Road, Rutherglen						1	1				
East Greenlees Road						1	1				
Bogleshole Road						1	1				
Westburn Road						1	1				
Johnstone Drive						1	1				
Burnside Road, Rutherglen						1	1				
Langlea Avenue, Cambuslang						1	1				
Wellside Drive, Cambuslang	1							1			
Graham Avenue, Cambuslang	1							1			
Crawfurd Road, Rutherglen	1							1			
Springfieldpark Road/Dukes Road	1							1			
Parkhill Drive, Rutherglen						1	1				
Footways											
Mill Street, Rutherglen	1							1			
Dukes Road / Stonelaw Rd, Rutherglen	1							1			
Morrison Street, Cambuslang						1	1				

		PRO	JECT S	STAT		PF	ROGR	AMM	E STAT	US	
Project Title	Briefing / Programme	Production Information	Billing	Tendering	On Site	Complete	Projects Complete	Projects on Programme	Projects Behind Programme	Projects altered Brief / Programme	Projects Held
Lower Bourtree Drive, Rutherglen	1							1			
Monkcastle Drive						1	1				
Fernhill Road/ Blairbeth Road	1							1			
Westburn Road, Cambuslang	1							1			
Hamilton Area											
Roads											
A723 Motherwell Road (Phase 2)						1	1				
Broomelton Road, Larkhall						1	1				
B758 Bardykes Road, Blantyre	1									1	
Wellhall Road (Phase 5)						1	1				
Caird St / New Park Street, Hamilton						1	1				
Forrest Street, Blantyre						1	1				
Clarkwell Road/Brankholm Brae, Hamilton						1	1				
Duke Street, Hamilton					1			1			
Stonefield Road, Blantyre						1	1				
Craigton Place, Blantyre						1	1				
Sweethope Place, Bothwell						1	1				
Glasgow Road, Blantyre						1	1				
A72, Lanark Road, Larkhall	1							1			
Murray Road, Uddingston						1	1				
Davington Drive, Hamilton						1	1				
Coatshill Ave/Morven Avenue, Blantyre						1	1				
Waverly Street, Hamilton						1	1				
Neilsland Road, Hamilton, Phase1	1								1		
Glenlee Street, Hamilton						1	1				
Canderside Toll Additional C/W Works	1							1			

		PRO	JECT S	STAT	US		PF	ROGR	AMMI	E STAT	US
Project Title	Briefing / Programme	Production Information	Billing	Tendering	On Site	Complete	Projects Complete	Projects on Programme	Projects Behind Programme	Projects altered Brief / Programme	Projects Held
Anderson Street, Hamilton (Phase 1)						1	1				
Anderson Street, Hamilton (Phase 2)						1	1				
Blantyre Farm Road, Hamilton						1	1				
Balfron Crescent/Gilmour Drive, Hamilton	1									1	
Glebe Street, Hamilton						1	1				
Royal Gardens, Bothwell						1	1				
Muir St, Hamilton						1	1				
Motehill, Hamilton						1	1				
Neilsland Road Phase 1	1							1			
A723, Portland Place, Hamilton						1	1				
Duke Street, Larkhall (Phase 2)						1	1				
Comrie Crescent, Hamilton						1	1				
Footways											
East Avenue, Blantyre (Phase 2)						1	1				
Priory Bridge Estate, Blantyre (Phase 1)						1	1				
Clyde Ave/ Park Dr/ Castlehill Cr, Ferniegair						1	1				
Woodhead Area, (Phase 6) Hamilton						1	1				
Strutherhill, Larkhall						1	1				
Fallside Road, Bothwell						1	1				
MacNeil Street, Larkhall	1							1			
Lanark Road, Garrion	1							1			
Hillhouse / Earnock Area (Clarkwell/Deveron/Comrie)						1	1				
Tweedsmuir Park, Hamilton.					1			1			
Limekilnburn Road, Quarter					1			1			
Kenmar Terrace, Hamilton	1							1			
Brackenhill/McDermid Drive, Hamilton						1	1				
Laurel Drive, Larkhall	1							1			

		PRO	JECT S	STAT	US		PF	ROGR	AMM	E STAT	us
Project Title	Briefing / Programme	Production Information	Billing	Tendering	On Site	Complete	Projects Complete	Projects on Programme	Projects Behind Programme	Projects altered Brief / Programme	Projects Held
Olifard Avenue, Bothwell	1							1			
Old Mill Road, Uddingston	1							1			
B7071 Uddingston Road, Bothwell						1	1				
East Kilbride Area											
Roads											
A726 EK to Strathaven						1	1				
B743 Muirkirk Road, Strathaven						1	1				
A71 Darvel Road, Strathaven						1	1				
B7086 Lesmahagow Road, Strathaven						1	1				
Maxwellton Avenue, East Kilbride						1	1				
Quarry Road, East Kilbride						1	1				
Centre Roundabout, East Kilbride						1	1				
Greenhills Road, East Kilbride						1	1				
Commercial Road, Strathaven						1	1				
Chapelton – Village Centre						1	1				
West Mains Road, East Kilbride						1	1				
Strathaven Road, East Kilbride						1	1				
Stewartfield Crescent, East Kilbride						1	1				
Priestknowe Roundabout, East Kilbride						1	1				
Milton Road, East Kilbirde						1	1				
High Common Road, East Kilbride						1	1				
St Leonards Road, East Kilbride						1	1				
Maxwell Drive, East Kilbride						1	1				
North Street, Strathaven						1	1				
Westwood Road, East Kilbride						1	1				

Project Title			PRO	JECT S	STAT		PF	ROGR	AMM	E STAT	US	
Peel Road, Thontonhall	Project Title	Briefing / Programme	Production Information	Billing	Tendering	On Site	Complete	Projects Complete	Projects on Programme	Projects Behind Programme	Projects altered Brief / Programme	Projects Held
Morrishall Road, East Kilbride	Station Road, Strathaven						1	1				
Morrishall Road, East Kilbride	Peel Road, Thontonhall						1	1				
Dunbar Hill, East Kilbride	Footways											
Wardlaw Crescent, East Kilbride         1         1         1         1         1         1         1         1         1         1         1         1         1         1         1         1         1         1         1         1         1         1         1         1         1         1         1         1         1         1         1         1         1         1         1         1         1         1         1         1         1         1         1         1         1         1         1         1         1         1         1         1         1         1         1         1         1         1         1         1         1         1         1         1         1         1         1         1         1         1         1         1         1         1         1         1         1         1         1         1         1         1         1         1         1         1         1         1         1         1         1         1         1         1         1         1         1         1         1         1         1         1         1         1 <t< td=""><td>Morrishall Road, East Kilbride</td><td></td><td></td><td></td><td></td><td></td><td>1</td><td>1</td><td></td><td></td><td></td><td></td></t<>	Morrishall Road, East Kilbride						1	1				
Livingston Drive, East Kilbride	Dunbar Hill, East Kilbride						1	1				
Coolgardie Green/Sydney Place, East Kilbride         1         1         1         1         1         1         1         1         1         1         1         1         1         1         1         1         1         1         1         1         1         1         1         1         1         1         1         1         1         1         1         1         1         1         1         1         1         1         1         1         1         1         1         1         1         1         1         1         1         1         1         1         1         1         1         1         1         1         1         1         1         1         1         1         1         1         1         1         1         1         1         1         1         1         1         1         1         1         1         1         1         1         1         1         1         1         1         1         1         1         1         1         1         1         1         1         1         1         1         1         1         1         1         1 <td>Wardlaw Crescent, East Kilbride</td> <td></td> <td></td> <td></td> <td></td> <td>1</td> <td></td> <td></td> <td>1</td> <td></td> <td></td> <td></td>	Wardlaw Crescent, East Kilbride					1			1			
Abbotsford Crescent, Strathaven       1       1       1         West Mains Road, East Kilbride       1       1       1         Kimberley Gardens , East Kilbride       1       1       1         Ontario/Sudbery, East Kilbride       1       1       1         Falkland Drive, East Kilbride       1       1       1         STRUCTURES       3       3       1       1       1         Rail Bridge Assessments       1       1       1       1       1       1       1       1       1       1       1       1       1       1       1       1       1       1       1       1       1       1       1       1       1       1       1       1       1       1       1       1       1       1       1       1       1       1       1       1       1       1       1       1       1       1       1       1       1       1       1       1       1       1       1       1       1       1       1       1       1       1       1       1       1       1       1       1       1       1       1       1       1       1       1 <td>Livingston Drive, East Kilbride</td> <td></td> <td></td> <td></td> <td></td> <td>1</td> <td></td> <td></td> <td>1</td> <td></td> <td></td> <td></td>	Livingston Drive, East Kilbride					1			1			
West Mains Road, East Kilbride         1         1         1           Kimberley Gardens , East Kilbride         1         1         1           Ontario/Sudbery, East Kilbride         1         1         1           Falkland Drive, East Kilbride         1         1         1           STRUCTURES         3         3         1         1           Rail Bridge Assessments         1         1         1         1           East Kilbride Town Centre Parapet Upgrading         1         1         1         1           Cander Bridge – Concrete Repairs         1         1         1         1           Duke Street Multi-storey car park waterproofing         1         1         1         1           FLOOD PREVENTION         3         1         1         1         1           Lady Watson Gardens         1         1         1         1         1           Earnock Burn/lona Ridge Study         1         1         1         1         1           Overton Road, Cambuslang         1         1         1         1         1	Coolgardie Green/Sydney Place, East Kilbride					1			1			
Kimberley Gardens , East Kilbride       1       1       1         Ontario/Sudbery, East Kilbride       1       1       1         Falkland Drive, East Kilbride       1       1       1         STRUCTURES       3       1       1       1         Rail Bridge Assessments       1       1       1       1         East Kilbride Town Centre Parapet Upgrading       1       1       1       1         Cander Bridge – Concrete Repairs       1       1       1       1         Duke Street Multi-storey car park waterproofing       1       1       1       1         FLOOD PREVENTION       3       1       1       1       1         Lady Watson Gardens       1       1       1       1       1         Earnock Burn/lona Ridge Study       1       1       1       1       1         Overton Road, Cambuslang       1       1       1       1       1       1       1	Abbotsford Crescent, Strathaven						1	1				
Ontario/Sudbery, East Kilbride         1         1         1           Falkland Drive, East Kilbride         1         1         1           STRUCTURES         3         3         3           Rail Bridge Assessments         1         1         1           East Kilbride Town Centre Parapet Upgrading         1         1         1           Cander Bridge – Concrete Repairs         1         1         1           Duke Street Multi-storey car park waterproofing         1         1         1           FLOOD PREVENTION         3         1         1         1           Lady Watson Gardens         1         1         1         1           Earnock Burn/lona Ridge Study         1         1         1         1           Strathaven Road, Hamilton         1         1         1         1           Overton Road, Cambuslang         1         1         1         1	West Mains Road, East Kilbride					1			1			
Falkland Drive, East Kilbride         1         1         1           STRUCTURES         3         3         4         4         4         4         4         4         4         4         4         4         4         4         4         4         4         4         4         4         4         4         4         4         4         4         4         4         4         4         4         4         4         4         4         4         4         4         4         4         4         4         4         4         4         4         4         4         4         4         4         4         4         4         4         4         4         4         4         4         4         4         4         4         4         4         4         4         4         4         4         4         4         4         4         4         4         4         4         4         4         4         4         4         4         4         4         4         4         4         4         4         4         4         4         4         4         4         4	Kimberley Gardens , East Kilbride					1			1			
STRUCTURES         Image: Contract of the paragraph of the	Ontario/Sudbery, East Kilbride					1			1			
Rail Bridge Assessments       1       1       1         East Kilbride Town Centre Parapet Upgrading       1       1       1         Cander Bridge – Concrete Repairs       1       1       1         Duke Street Multi-storey car park waterproofing       1       1       1         FLOOD PREVENTION       2       2       1       1       1         Lady Watson Gardens       1       1       1       1       1       1         Earnock Burn/lona Ridge Study       1       1       1       1       1       1       1       1       1       1       1       1       1       1       1       1       1       1       1       1       1       1       1       1       1       1       1       1       1       1       1       1       1       1       1       1       1       1       1       1       1       1       1       1       1       1       1       1       1       1       1       1       1       1       1       1       1       1       1       1       1       1       1       1       1       1       1       1       1       1 <td< td=""><td>Falkland Drive, East Kilbride</td><td></td><td></td><td></td><td></td><td>1</td><td></td><td></td><td>1</td><td></td><td></td><td></td></td<>	Falkland Drive, East Kilbride					1			1			
East Kilbride Town Centre Parapet Upgrading  Cander Bridge – Concrete Repairs  Duke Street Multi-storey car park waterproofing  FLOOD PREVENTION  Lady Watson Gardens  Earnock Burn/lona Ridge Study  Strathaven Road, Hamilton  Overton Road, Cambuslang  1 1 1	<u>STRUCTURES</u>											
Cander Bridge – Concrete Repairs         1         1         1           Duke Street Multi-storey car park waterproofing         1         1         1           FLOOD PREVENTION         2         2         1         1           Lady Watson Gardens         1         1         1         1           Earnock Burn/lona Ridge Study         1         1         1         1           Strathaven Road, Hamilton         1         1         1         1           Overton Road, Cambuslang         1         1         1         1	Rail Bridge Assessments		1						1			
Duke Street Multi-storey car park waterproofing    1	East Kilbride Town Centre Parapet Upgrading						1	1				
waterproofing         1         1         1         1         1         1         1         1         1         2         2         2         2         2         2         2         2         2         2         2         2         2         2         2         2         2         2         2         2         2         2         2         2         2         2         2         2         2         2         2         2         2         2         2         2         2         2         2         2         2         2         2         2         2         2         2         2         2         2         2         2         2         2         2         2         2         2         2         2         2         2         2         2         2         2         2         2         2         2         2         2         2         2         2         2         2         2         2         2         2         2         2         2         2         2         2         2         2         2         2         2         2         2         2         2         <	Cander Bridge – Concrete Repairs						1	1				
Lady Watson Gardens         1         1           Earnock Burn/lona Ridge Study         1         1           Strathaven Road, Hamilton         1         1           Overton Road, Cambuslang         1         1							1	1				
Lady Watson Gardens         1         1           Earnock Burn/lona Ridge Study         1         1           Strathaven Road, Hamilton         1         1           Overton Road, Cambuslang         1         1	FLOOD PREVENTION											
Earnock Burn/Iona Ridge Study  1  Strathaven Road, Hamilton  1  Overton Road, Cambuslang  1  1  1  1  1  1  1  1  1  1  1  1  1						1			1			
Strathaven Road, Hamilton  1 1  Overton Road, Cambuslang  1 1	-		1			'						
Overton Road, Cambuslang 1 1	,						1	1				
		1							1			
Armour Court, Blantvre	Armour Court, Blantyre		1						1			

		PRO	JECT S	STAT		PF	ROGR	AMM	E STAT	US	
Project Title	Briefing / Programme	Production Information	Billing	Tendering	On Site	Complete	Projects Complete	Projects on Programme	Projects Behind Programme	Projects altered Brief / Programme	Projects Held
Metropolitan Glasgow Strategic Drainage Plan (Contribution)	1							1			
CYCLING WALKING AND SAFER STREETS											
Route Action Plans											
B758 Blantyre Farm Road						1	1				
A70 to Council Boundary						1	1				
A706 Jarviswood						1	1				
Accident Investigation Prevention Schemes											
Calderwood Road/Duke Street, Cambuslang	1									1	
Rutherglen Cross						1	1				
Western Road, Cambuslang	1							1			
A726 Strathaven Road						1	1				
Columbie Junction						1	1				
Pedestrian Crossings											
Hamilton Road, Bothwell						1	1				
Calderwood Road, East Kilbride						1	1				
20mph Speed limits – various sites						1	1				
Vehicle Activated Sites – various sites					1			1			
Road safety publicity/promotional materials		1						1			
40mph speed at Kilncadzow						1	1				

	PROJECT STATUS								AMM	E STAT	us
Project Title	Briefing / Programme	Production Information	Billing	Tendering	On Site	Complete	Projects Complete	Projects on Programme	Projects Behind Programme	Projects altered Brief / Programme	Projects Held
Engineering Measures at Schools – various locations											
Dixon Street, Hamilton						1	1				
TRO's		1						1			
Hamilton College						1	1				
St Elizabeths – one way		1						1			
Kirkland Park, Starthaven						1	1				
Footpath at Strathaven Academy					1			1			
Cycle Routes											
East Kilbride to Glasgow		1						1			
Lanark to Carstairs Junction	1										1
Anti-skid at Pedstrian crossings											
Wallace Street, Lanark						1	1				
Woodstock Road, Lanark	1								1		
Network Improvements											
Torfoot near Strathaven – new signage						1	1				
Rothesay Street – new signage and road markings						1	1				
Sydes Brae – new directional signage						1	1				
Boghall Road, Carluke – new signs						1	1				
Stonehouse Cross – bollards						1	1				
Station Road, Strathaven – lining works						1	1				
Lower Bourntree Drive, Burnside – signage works						1	1				
Brownside Road, Cambuslang – new signage	1							1			

		PRO	JECT S	STAT		PI	ROGR	AMM	E STAT	US	
Project Title	Briefing / Programme	Production Information	Billing	Tendering	On Site	Complete	Projects Complete	Projects on Programme	Projects Behind Programme	Projects altered Brief / Programme	Projects Held
Cairnwell Avenue – lining works						1	1				
Hamilton Infrastructure traffic modelling						1	1				
HAMILTON CIRCLE STATION		1						1			
M74 EXTENSION		1						1			
SCHOOLS MODERNISATION											
Biggar High School						1	1				
Lanark High School						1	1				
Larkhall Acadamy						1	1				
Strathaven Acadamy						1	1				
Trinity High School						1	1				
Uddingston High School						1	1				
John Ogilvie High school						1	1				
Earnock High School						1	1				
Hamilton Grammar						1	1				
Carluke High School						1	1				
Calderglen High School						1	1				
CANDERSIDE MAINTENANCE DEPOT					1			1			
SPT AND JOINT FUNDED PROJECTS											
Carluke Park and Ride					1			1			
National Cycle Route 74					1			1			
Route Action Plans					1			1			

		PRO	JECT S	STAT	JS		PF	ROGR	АММІ	STAT	US
Project Title	Briefing / Programme	Production Information	Billing	Tendering	On Site	Complete	Projects Complete	Projects on Programme	Projects Behind Programme	Projects altered Brief / Programme	Projects Held
Bus Infrastructure Improvements					1			1			
Larkhall to Milngavie – bridges snagging works	1										1
TOTALS	30	9	0	0	18	136	136	49	2	3	3

# **General Services Capital Programme 2009/10 Non-Housing Summary - Variance Explanations**

Project Name Neilsland Road, Hamilton Phase 1	<u>Status</u> Behind	Variance Explanation Project reprogrammed due to ongoing works being carried out by Scottish Gas Networks.
Woodstock Road, Lanark	Behind	Works have been delayed due to recent bad weather conditions.