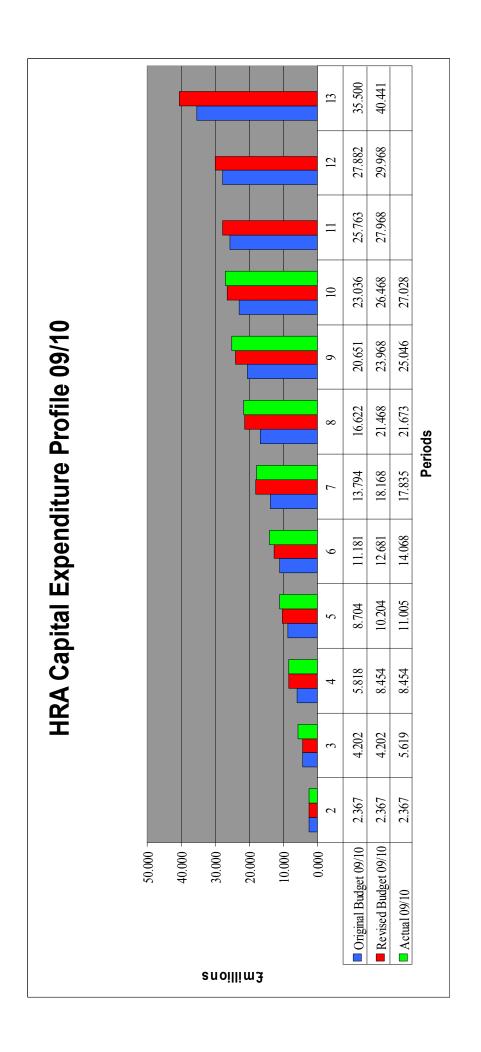
# South Lanarkshire Council

## Housing Capital Programme 2009/10 As At 23 December 2009

	£000's	£000's
Anticipated Capital Expenditure 2009/10 and Projected Out-turn 2009/10		
2008/09 Carry Forward plus New Projects Approved in 2009/10		40,441
Estimated Financing Position 2009/10		
<ol> <li>Capital Receipts – House Sales</li> <li>Capital Receipts – Land Sales</li> <li>Borrowing</li> <li>Capital Financed from Current Revenue</li> <li>Specific Grant</li> </ol>	4,170 1,700 23,154 11,075 342	<u>40,441</u>
Actual Expenditure to 23 December 2009		
Carry Forward plus New Projects		27,028
Actual Financing Position to 23 December 2009		
<ol> <li>Capital Receipts – House Sales</li> <li>Capital Receipts – Land Sales</li> <li>Borrowing</li> <li>Capital Financed from Current Revenue</li> <li>Specific Grant</li> </ol>	4,508 248 10,387 11,075 810	
		<u>27,028</u>



# HOUSING CAPITAL PROGRAMME 2009/10

#### **EXECUTIVE SUMMARY**

## PERIOD 10 ENDED 23 DECEMBER 2009

#### **Expenditure Periods**

Number of Drainete	1	2	3	4	5	6	7	8	9	10	11	12	13
Number of Projects Carried Forward from 2008/09 Programme	-	50	31	32	29	24	24	27	27	22			
Approved from 2009/10 Programme	_	266	280	285	294	296	298	301	328	331			
Total Projects Currently Reported		316	<u>311</u>	317	323	320	322	328	<u>355</u>	353			
Projects Complete	-	213	228	232	237	245	248	249	253	259			
Projects on Programme	-	97	75	77	77	62	60	66	94	82			
Projects Behind Programme	-	3	5	5	5	6	6	4	2	4			
Projects Altered Brief / Programme	-	3	3	3	4	7	7	7	3	4			
Projects Held	<u>-</u>	- 316	<u>-</u> 311	<u>-</u> 317	323	320	1 322	2 328	3 355	4 353			
Project Status Design Feasibility	-	44	39	42	35	31	23	26	52	53			
Sketch Design	-	0	0	0	0	0	0	0	-	-			
Detailed Design	-	2	1	1	3	2	7	3	-	-			
Production Information	-	10	14	13	6	8	7	11	13	11			
Tendering	-	13	10	8	14	10	12	10	10	8			
On Site	-	34	19	21	28	24	25	29	27	22			
Complete	<u>-</u>	213 316	228 311	232 317		245 320				259 353			

# Housing Capital Programme 2009/10 Period 10 Variance Explanations

Project Name Ferniegair, Larkhall; Kitchens and Bathrooms	<u>Status</u> Behind	Variance Explanation Current delay is due to the discovery of asbestos in the ceilings.
Ashgill and Crossford; External Fabrics	Behind	The project has been delayed pending the outcome of external funding bids.
Springbank Travelling People Site, EK; Pitch Upgrading Works	Behind	Adverse weather conditions have resulted in a delay to the treatment of fencing.
Auchenraith, Blantyre; Kitchens and Bathrooms	Behind	Works have been delayed following access issues to the premises.

# General Services Capital Programme 2009/10 as at Period 10 – 23 December 2009

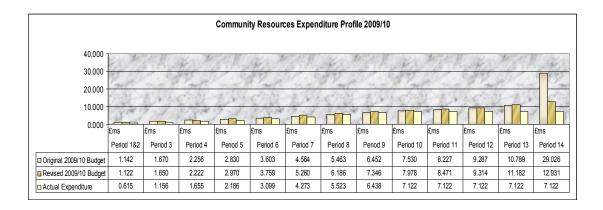
Resource Name	Annual Budget £000	C/Fwd & Slippage B/F £000	Total Original Budget £000	Agreed Adjs £000	Net Movement £000	Total Budget £000	Estimate to Date £000	<u>Actual</u> <u>£000</u>
Community Resource	26							
Environmental	<u></u>	0	0	40	0	40	0	0
Facs & Culture	1,130	478	1,608	461	(1,076)	993	429	412
Land & Fleet	0	268	268	270	Ó	538	332	321
SL Leisure	3,328	6,445	9,773	2,068	(4,626)	7,215	4,972	4,831
Support Services	10,987	6,390	17,377	(973)	(12,259)	4,145	2,245	1,558
Resource Total	15,445	13,581	29,026	1,866	(17,961)	12,931	7,978	7,122
Corporate Resources	3							
Office Accom	0	759	759	234	450	1,443	669	560
Resource Total	0	759	759	234	450	1,443	669	560
Education Resources								
Disabled Access	0	59	59	(59)	0	0	0	0
Other	0	(155)	(155)	1,949	0	1,794	909	1,255
School Refurb	83,800	29,487	113,287	3,437	(29,132)	87,592	49,732	45,271
ICT	1,400	70	1,470	0	0	1,470	410	425
Resource Total	85,200	29,461	114,661	5,327	(29,132)	90,856	51,051	46,951
Enterprise Resources	3							
Planning	100	698	798	(200)	(200)	398	361	246
Regeneration	2,781	5,239	8,020	4,520	(1,910)	10,630	6,087	4,649
Roads	14,724	641	15,365	2,783	1,650	19,798	11,679	13,140
Resource Total	17,605	6,578	24,183	7,103	(460)	30,826	18,127	18,035
Finance & IT Resource	ces							
Finance Services	0	86	86	0	(51)	35	25	5
IT Services	222	951	1,173	344	0	1,517	1,150	1,048
Resource Total	222	1,037	1,259	344	(51)	1,552	1,175	1,053
H & T Resources								
Improve Grants	0	0	0	5,971	0	5,971	3,555	3,477
Tech Services	0	1,740	1,740	459	(1,150)	1,049	452	49
Resource Total	0	1,740	1,740	6,430	(1,150)	7,020	4,007	3,526
Social Work Resourc	es							
Social Work	5,446	3,061	8,507	0	(2,923)	5,584	3,871	3,627
Resource Total	5,446	3,061	8,507	0	(2,923)	5,584	3,871	3,627
	,	•	•		, ,	,	,	ŕ
Overall Total	123,918	56,217	180,135	21,304	(51,227)	150,212	86,878	80,874

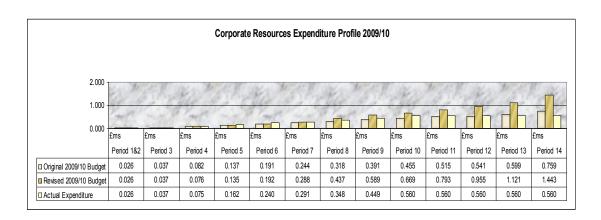
## <u>General Services Capital Programme 2009/10</u> <u>As at Period 10 – 23 December 2009</u>

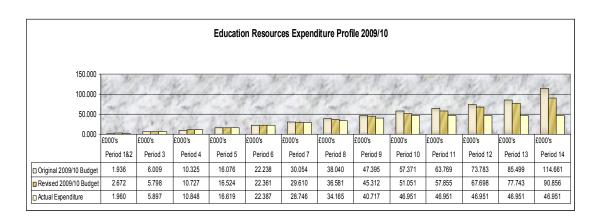
	2009-10 Original Estimate inc C/F	2009-10 Revised Budget	2009-10 Budget to 23/12/09	2009-10 Actual to 23/12/09
Expenditure	£m	£m	£m	£m
General Fund Programme (assuming adjustments agreed)	180.135	150.212	86.878	80.874
Income	2009-10 Budget	2009-10 Funding Adjustments	2009-10 Revised Budget	2009-10 Actual to 23/12/09
	£m	£m	£m	£m
Core Borrowing funded in Revenue Support Grant	16.027	0.000	16.027	16.027
Prudential Borrowing	104.204	(28.033)	76.171	76.171
Contribution from Fairer Scotland Fund	1.396	` 0.625 <sup>´</sup>	2.021	1.067
Heritage Lottery/ Sportscotland Grant	0.495	0.283	0.778	0.544
European Regional Development Fund	0.123	0.080	0.203	0.000
Planning Gain	0.118	(0.058)	0.060	0.060
Partners (Including SPT, Historic Scotland, ADAT, Clyde Gateway URC, Rutherglen Common Good)	1.205	4.303	5.508	3.779
Scottish Government:				
- School Buildings Improvement Fund	6.000	0.000	6.000	6.000
- Contaminated Land	0.281	0.000	0.281	0.281
- Efficiency and Reform	0.222	0.000	0.222	0.222
- Information & Communication Technology	0.900	0.000	0.900	0.900
- Cycling, Walking and Safer Streets	0.544	0.000	0.544	0.544
- Capital Grant	6.994	0.000	6.994	6.994
<ul> <li>Acceleration of Capital Grant for Udston Primary</li> </ul>	4.950	0.000	4.950	0.609
- Vacant and Derelict Land	0.000	2.422	2.422	2.237
- Gypsy Travellers	0.000	0.079	0.079	0.036
- Zero Waste Fund	0.000	0.240	0.240	0.000
- Countryside Ranger Service	0.000	0.017	0.017	0.000
- Private Housing Scheme of Assistance	0.000	4.771	4.771	3.578
Capital Receipts	17.476	1.297	18.773	10.883
Capital Financed From Revenue	0.261	(0.141)	0.120	0.099
Specific Reserves	0.785	1.398	2.183	2.183
Repairs and Renewals Fund	18.154	(17.206)	0.948	0.948
TOTAL FUNDING	180.135	(29.923)	150.212	133.162

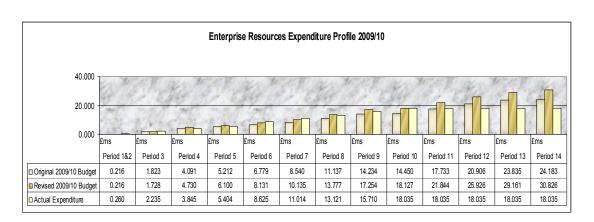
□ Original 2009/10 Budget
■ Revised 2009/10 Budget
□ Actual Expenditure Period 14 180.135 150.212 80.874 £ms Period 13 129.220 132.749 80.874 Period 12 111.142 115.869 80.874 Period 11 80.874 96.121 99.089 Period 10 84.903 86.878 80.874 Period 9 78.374 70.597 72.924 Ems Period 8 63.649 59.548 58.611 £ms Period 7 46.229 49.660 49.827 £ms Period 6 38.549 34.864 37.441 Period 5 25.810 28.211 27.737 Period 4 17.840 19.534 18.157 Period 3 10.179 10.129 9.995 Period 1&2 3.552 4.269 3.094 Revised 2009/10 Budget ☐ Original 2009/10 Budget 200.000 180.000 160.000 140.000 120.000 100.000 80.000 60.000 0.000 40.000 ☐ Actual Expenditure

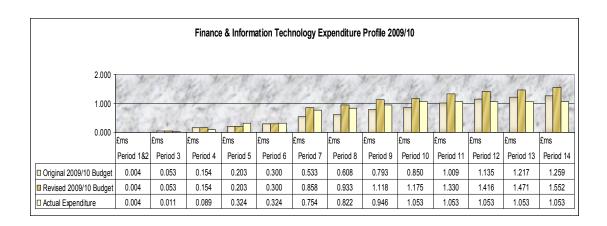
2009/10 Capital Expenditure Profile

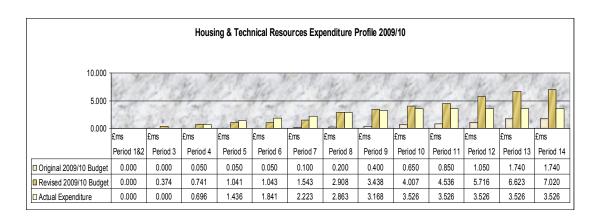


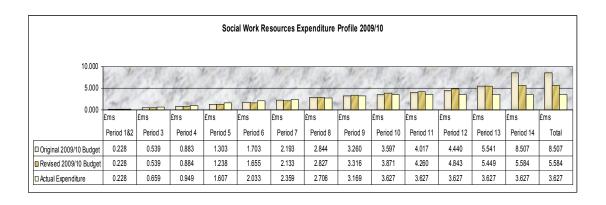












#### **GENERAL SERVICES CAPITAL PROGRAMME 2009/10**

#### **BUILD EXECUTIVE SUMMARY**

#### PERIOD 10 ENDED 23 DECMBER 2009

#### **Expenditure Periods**

	1	2	3	4	5	6	7	8	9	10	11	12	13
Projects Complete	-	123	115	108	110	112	111	112	116	120			
Projects on Programme	-	109	119	146	144	153	157	153	158	157			
Projects Behind Programme	-	1	1	2	3	3	5	2	1	1			
Projects Altered Brief / Programme	-	5	2	2	2	4	3	7	7	6			
Projects Held	<u>-</u>	27 265	19 256	15 273	24 283	23 295	21 297	22 296	23 305	22 306			
Project Status													
Design Feasibility	-	96	98	125	132	142	138	125	128	127			
Sketch Design	-	5	3	1	2	1	1	1	-	-			
Detailed Design	-	6	4	4	5	5	3	2	2	2			
Production Information	-	2	3	3	3	4	10	10	8	8			
Tendering	-	10	5	3	4	4	8	14	14	11			
On Site	-	23	28	29	27	27	26	32	37	38			
Complete	<u>-</u>	123 265	115 256	108 273	110 283	112 295	111 297	112 296	116 305	120 306			

# **General Services Capital Programme 2009/10 Build Programme Period 10 Variance Explanations**

**Project Name** <u>Status</u>

<u>Variance Explanation</u>
Delays have been experienced in confirming the scope and specification of the works. Replacement HQ Cooling Tower Behind

## **GENERAL SERVICES CAPITAL PROGRAMME 2009/10**

## **NON BUILDING EXECUTIVE SUMMARY**

## PERIOD 10 ENDED 23 DECEMBER 2009

					<u>E</u>	xpen	ditur	e Pe	riods				
	1	2	3	4	5	6	7	8	9	10	11	12	13
Number of Projects													
Carried Forward 08/09 Programme	-	-	43	43	43	43	43	43	43	43	-	-	-
Approved from 09/10 Programme	-	-	5	5	9	18	19	17	17	16	-	-	-
Total Projects Currently Reported	_	-	48	48	52	61	62	60	60	59	-	-	-
Programme Status													
Projects Completed	-	-	0	1	2	4	5	8	8	9	-	-	-
Projects Ahead of Programme	-	-	10	13	17	19	19	16	15	15	-	-	-
Projects on Programme	-	-	35	29	26	30	26	17	16	15	-	-	-
Projects Behind Programme	-	-	3	5	7	8	12	19	21	20	-	-	-
Projects, Altered Brief/Programme	-	-	-	-	-	-	-	-	-	-	-	-	-
	_	-	48	48	52	61	62	60	60	59	-	-	_

# General Services Capital Programme 2009/10 Non-Build Summary - Project Status

Type	Reference	Project	Status
C/F	COM081	SLL Refurbishment Programme	Ahead of Programme
C/F	COM149	Refurbishment Programme XMD01-20	Ahead of Programme
C/F	COM149 COM151	Woodlands Investment Programme	Ahead of Programme
NEW	COM191	Parks & Play / Project Design and Development	Ahead of Programme
C/F	COM210	Greenspace	Ahead of Programme
C/F	EDU106	ICT Solutions for Learning	Ahead of Programme
C/F	EDU160	Secondary Schools Loose Furniture	Ahead of Programme
C/F	ENT149	Contaminated Land	Ahead of Programme
C/F	ENT301	Langlands West Development	Ahead of Programme
C/F	ENT307	Vacant and Derelict Land	•
C/F	ENT307		Ahead of Programme
		Clyde Gateway	Ahead of Programme
C/F	ENT340	Community Regeneration Partnership	Ahead of Programme
C/F	FIT016	Corporate Land and Property Programme	Ahead of Programme
C/F	FIT023	Caird Centre Upgrade	Ahead of Programme
C/F	FIT024	Almada Street Farm Upgrade	Ahead of Programme
C/F	COM072	Crematorium Development	Behind Programme
C/F	COM075	IT Strategy	Behind Programme
C/F	COM160	Halls Improvement	Behind Programme
NEW	COM247	Dunedin Recreation Area	Behind Programme
NEW	COM250	St Andrew's & St Bride's High School Sports Pitch	Behind Programme
C/F	ENT189	Clyde Gateway Support - Acquisition of Adjoining Land	Behind Programme
C/F	ENT310	East Kilbride Masterplan	Behind Programme
C/F	ENT311	Peacock Cross	Behind Programme
C/F	ENT320	Historic Regeneration Fund - Leadhill CARS	Behind Programme
NEW	ENT323	Small Business Infrastructure Development	Behind Programme
C/F	ENT326	Town and Village Centres - Lesmahagow	Behind Programme
C/F	ENT327	Town and Village Centres - Rural Villages	Behind Programme
NEW	ENT347	Rural Investment Plan	Behind Programme
NEW	ENT354	Cambuslang Park	Behind Programme
C/F	FIT015	Customer Relations Management inc CSC	Behind Programme
C/F	FIT017	Implementation of Web Based Purchase	Behind Programme
C/F	FIT027	Efficiency and Reform Funding	Behind Programme
NEW	HTR31	Environmental Improvements	Behind Programme
NEW	HTR41	Procurement of Homeless Accommodation	Behind Programme
NEW	HTR45	Private Housing Scheme of Assistance	Behind Programme
C/F	COM063	Castlebank Park	On Programme
C/F	COM162	Landfill Tax Programme	On Programme
C/F	COM202	Planning Gain Projects	On Programme
C/F	COM208	Country Parks Parent XMP01-03	On Programme
C/F	COM219	Hareleeshill Sports Pitch	On Programme
NEW	COM254	Law Community Playpark	On Programme
NEW	COM255	Murray Mortuary Chapel	On Programme
	-	, , ,	<b>5</b>

## Appendix E

NEW	COM256	Air Quality Signage Project	On Programme
NEW	COM257	Planning Gain - Hagholm Road, Cleghorn	On Programme
NEW	COM258	Planning Gain - Grange Road, Pettinain	On Programme
C/F	ENT127	M74 Extension	On Programme
C/F	ENT205	Property Development Initiative	On Programme
C/F	ENT325	Town and Village Centres - Larkhall	On Programme
C/F	FIT011	New FMS Modules and Systems Development	On Programme
C/F	HTR40	Sundry Debtors System Replacement	On Programme
C/F	COM155	Lanark Racecourse Outdoor Sports	Project Complete
C/F	COM193	Indoor Training Facility	Project Complete
C/F	COM220	Clyde Walkway	Project Complete
C/F	COM237	Forth Pitches	Project Complete
NEW	COM246	Zero Waste Fund	Project Complete
C/F	ENT141	EK Town Centre	Project Complete
C/F	ENT324	Town and Village Centres - Lanark Phase 2	Project Complete
C/F	ENT328	Rural Development Action Plan	Project Complete
NEW	FIT028	EDRMS System	Project Complete

# General Services Capital Programme 2009/10 Non-Build Programme Period 10 Variance Explanations

Project Name	<u>Status</u>	Variance Explanation
Crematorium Development	Behind	Current underspend is the result of a phasing issue.
IT Strategy	Behind	Profiled spend still to be confirmed. No overspend is anticipated.
Halls Improvement	Behind	Underspend is due to a profiling issue.
Dunedin Recreation Area	Behind	All planned works are now complete, however the current underspend is due to a delay in receiving invoices.
St Andrew's & St Bride's High School Sports Pitch	Behind	Expenditure is behind profile due to additional survey works required before the project can be progressed.
Clyde Gateway Support - Acquisition of Adjoining Land	Behind	Current underspend is the result of a phasing issue.
East Kilbride Masterplan	Behind	Current underspend is the result of a phasing issue.
Peacock Cross	Behind	Expenditure is behind profile due to payments in relation to the Compulsory Purchase Order being made in two instalments rather than one and subsequent timing differences as a result of the revised payment method.
Historic Regeneration Fund - Leadhill CARS	Behind	Current underspend is the result of a phasing issue.
Small Business Infrastructure Development	Behind	Current underpsend is due to expenditure being delayed pending the results of ERDF bids at Biggar, Clydesmill, Hamilton and Rutherglen. As the outcome will not be known until February, it is unlikely that the projects will commence until next financial year.
Town and Village Centres - Lesmahagow	Behind	Current underspend is the result of a phasing issue.
Town and Village Centres - Rural Villages	Behind	Current underspend is due to a delay in processing the retention payment.
Rural Investment Plan	Behind	Current underspend is due to works progressing behind schedule.

Project Name Cambuslang Park	<u>Status</u> Behind	<u>Variance Explanation</u> Current underspend is the result of a phasing issue.
Customer Relations Management inc CSC	Behind	Current underspend is the result of a phasing issue.
Implementation of Web Based Purchase	Behind	Current underspend is the result of a phasing issue.
Efficiency and Reform Funding	Behind	Current underspend is the result of a phasing issue in relation to the purchase of equipment for the Data Centre.
Environmental Improvements	Behind	Current underspend is due to a delay in receiving invoices.
Procurement of Homeless Accommodation	Behind	Current underspend is due to the ongoing investigation into the procurement of homeless accomodation which will continue to progress during 2009/10. A number of projects are durrently being considered including the upgrade of Eva Burrows House.
Private Housing Scheme of Assistance	Behind	Current underspend is the result of a phasing issue.

#### NON - HOUSING CAPITAL PROGRAMME 2009 / 2010

#### **ROADS EXECUTIVE SUMMARY**

#### PERIOD 10 ENDED 23 DECEMBER 2009

						<u> </u>	Payme	nt Per	<u>iods</u>					
		1	2	3	4	5	6	7	8	9	10	11	12	13
Number of Projects														
Total Projects Currently Reported					167	167	168	174	183	183	193			
Programme Status														
Projects Complete					39	44	55	77	100	100	124			
Projects on Programme					126	122	112	96	80	80	64			
Projects Behind Programme					2	0	1	0	0	0	1			
Projects, Altered Brief / Programme					0	1	0	1	1	1	1			
Projects Held					0	0	0	0	2	2	3			
-		-	-	-	167	167	168	174	183	183	193	0	0	0
Project Status														
Briefing					95	93	73	61	54	54	39			
Production Information					8	8	12	9	10	10	10			
Billing					0	0	0	0	0	0	0			
Tendering					0	0	0	0	0	0	0			
On Site					25	22	28	27	19	19	20			
Complete					39	44	55	77	100	100	124			
•	-	-	-	-	167	167	168	174	183	183	193	0	0	0

# Roads Capital Programme 2009/10 Project Status

		PRO	JECT	Γ STA	TUS		PROGRAMME STATUS						
Project Title	Briefing / Programme	Production Information	Billing	Tendering	On Site	Complete	Projects Complete	Projects on Programme	Projects Behind Programme	Projects altered Brief / Programme	Projects Held		
ROADS / FOOTWAYS INVESTMENT PLAN													
Clydesale Area													
Roads													
B7056 Crossford – Braidwood						1	1						
Clyde Street						1	1						
B7086 Boghead – Deadwaters						1	1						
B7086 Kirkmuirhill – Auchenheath						1	1						
B7018 Eastwood Road						1	1						
B7078 Carlisle Road/Eastwood Road						1	1						
A721 Harelaw – Columbie						1	1						
A73 Millhill						1	1						
A706 Harelaw – Forth						1	1						
A70 Lang Whang						1	1						
B7016 / A70 Woodend						1	1						
Biggarshields Road						1	1						
Overfingland area						1	1						
Coronation Street/Woodside Road						1	1						
Burns Road, Knoweback, Hawthornedene						1	1						
Violet Bank, Dormiston Road						1	1						
Honeybank						1	1						
A73 Glamis Avenue – Castlebank Road						1	1						
Carmichael Street						1	1						
Park Ave/Moss Rd/Ardgowan Cres/Cardean Crt/St Charles St						1	1						

Climpy Rd, Whaupmill, Merlindale			1	1			
A70 Lanark Road			1	1			
A721 / Caldwell Terrace			1	1			
South Vennel			1	1			
Biggar Mill Road			1	1			
View Park			1	1			
Footways							
A73 Underbank	1						1
Muir Street, Law			1	1			
Rutherglen Area							
Roads							
Bridge Street, Cambuslang			1	1			
A749 EK Road (Northbound)			1	1			
Hamilton Road, Rutherglen			1	1			
East Greenlees Road			1	1			
Bogleshole Road			1	1			
Westburn Road			1	1			
Johnstone Drive			1	1			
Burnside Road, Rutherglen			1	1			
Langlea Avenue, Cambuslang			1	1			
Wellside Drive, Cambuslang	1				1		
Graham Avenue, Cambuslang	1				1		
Crawfurd Road, Rutherglen	1				1		
Springfieldpark Road/Dukes Road	1				1		
Parkhill Drive, Rutherglen			1	1			
Footways							
Mill Street, Rutherglen	1				1		
Dukes Road / Stonelaw Rd, Rutherglen	1				1		
Morrison Street, Cambuslang			1	1			
Lower Bourtree Drive, Rutherglen	1				1		
Monkcastle Drive			1	1			
Fernhill Road/ Blairbeth Road	1				1		

Westburn Road, Cambuslang	1					1		
Hamilton Area								
Roads								
A723 Motherwell Road (Phase 2)				1	1			
Broomelton Road, Larkhall				1	1			
B758 Bardykes Road, Blantyre	1					1		
Wellhall Road (Phase 5)				1	1			
Caird St / New Park Street, Hamilton				1	1			
Forrest Street, Blantyre				1	1			
Clarkwell Road/Brankholm Brae, Hamilton				1	1			
Duke Street, Hamilton			1			1		
Stonefield Road, Blantyre				1	1			
Craigton Place, Blantyre				1	1			
Sweethope Place, Bothwell				1	1			
Glasgow Road, Blantyre				1	1			
A72, Lanark Road, Larkhall	1					1		
Murray Road, Uddingston				1	1			
Davington Drive, Hamilton				1	1			
Coatshill Ave/Morven Avenue, Blantyre				1	1			
Waverly Street, Hamilton				1	1			
Neilsland Road, Hamilton, Phase1	1						1	
Glenlee Street, Hamilton				1	1			
Canderside Toll Additional C/W Works	1					1		
Anderson Street, Hamilton (Phase 1)				1	1			
Anderson Street, Hamilton (Phase 2)				1	1			
Blantyre Farm Road, Hamilton				1	1			
Balfron Crescent/Gilmour Drive, Hamilton	1					1		
Glebe Street, Hamilton				1	1			
Royal Gardens, Bothwell	1					1		
Muir St, Hamilton	1					1		
Motehill, Hamilton				1	1			
Neilsland Road Phase 1	1					1		

A723, Portland Place, Hamilton				1	1			
Duke Street, Larkhall (Phase 2)				1	1			
Comrie Crescent, Hamilton				1	1			
Footways								
East Avenue, Blantyre (Phase 2)				1	1			
Priory Bridge Estate, Blantyre (Phase 1)				1	1			
Clyde Ave/ Park Dr/ Castlehill Cr, Ferniegair				1	1			
Woodhead Area, (Phase 6) Hamilton				1	1			
Strutherhill, Larkhall				1	1			
Fallside Road, Bothwell	1					1		
MacNeil Street, Larkhall	1					1		
Lanark Road, Garrion	1					1		
Hillhouse / Earnock Area (Clarkwell/Deveron/Comrie)				1	1			
Tweedsmuir Park, Hamilton.			1			1		
Limekilnburn Road, Quarter			1			1		
Kenmar Terrace, Hamilton	1					1		
Brackenhill/McDermid Drive, Hamilton				1	1			
Laurel Drive, Larkhall	1					1		
Olifard Avenue, Bothwell	1					1		
Old Mill Road, Uddingston	1					1		
B7071 Uddingston Road, Bothwell				1	1			
East Kilbride Area								
Roads								
A726 EK to Strathaven				1	1			
B743 Muirkirk Road, Strathaven				1	1			
A71 Darvel Road, Strathaven				1	1			
B7086 Lesmahagow Road, Strathaven				1	1			
Maxwellton Avenue, East Kilbride				1	1			
Quarry Road, East Kilbride				1	1			
Centre Roundabout, East Kilbride				1	1			
Greenhills Road, East Kilbride		1		1	1			

		I	I	l	1	I	T	1	
Commercial Road, Strathaven				1	1				
Chapelton – Village Centre				1	1				
West Mains Road, East Kilbride			1			1			
Strathaven Road, East Kilbride				1	1				
Stewartfield Crescent, East Kilbride			1			1			
Priestknowe Roundabout, East Kilbride				1	1				
Milton Road, East Kilbirde				1	1				
High Common Road, East Kilbride				1	1				
St Leonards Road, East Kilbride				1	1				
Maxwell Drive, East Kilbride				1	1				
North Street, Strathaven				1	1				
Westwood Road, East Kilbride				1	1				
Station Road, Strathaven				1	1				
Peel Road, Thontonhall				1	1				
Footways									
Morrishall Road, East Kilbride				1	1				
Dunbar Hill, East Kilbride				1	1				
Wardlaw Crescent, East Kilbride			1			1			
Livingston Drive, East Kilbride			1			1			
Coolgardie Green/Sydney Place, East Kilbride			1			1			
Abbotsford Crescent, Strathaven				1	1				
West Mains Road, East Kilbride			1			1			
Kimberley Gardens , East Kilbride			1			1			
Ontario/Sudbery, East Kilbride			1			1			
Falkland Drive, East Kilbride			1			1			
STRUCTURES									
Rail Bridge Assessments	1					1			
East Kilbride Town Centre Parapet Upgrading				1	1				
Cander Bridge – Concrete repairs				1	1				
Duke Street Multi-storey car park waterproofing				1	1				

FLOOD PREVENTION									
Lady Watson Gardens				1			1		
Earnock Burn/Iona Ridge Study		1					1		
Strathaven Road, Hamilton		·			1	1	•		
Overton Road, Cambuslang	1				•	•	1		
Armour Court, Blantyre	<del>  '</del>	1					1		
Metropolitan Glasgow Strategic Drainage Plan (Contribution)	1	1					1		
CYCLING WALKING AND SAFER STREETS									
Route Action Plans								 	
B758 Blantyre Farm Road					1	1			
A70 to Council Boundary					1	1			
A706 Jarviswood					1	1			
Accident Investigation Prevention Schemes									
Calderwood Road/Duke Street, Cambuslang	1						1		
Rutherglen Cross					1	1			
Western Road, Cambuslang	1						1		
A726 Strathaven Road	1						1		
Columbie Junction					1	1			
Pedestrian Crossings									
Hamilton Road, Bothwell					1	1			
Calderwood Road, East Kilbride				1			1		
20mph Speed limits – various sites					1	1			
Zempii Opeca iiiiita – vailous sites					'				
Vehicle Activated Sites – various sites				1			1		
Road safety publicity/promotional materials		1					1		

40mph speed at Kilncadzow					1	1			
Engineering Measures at Schools ~ various locations									
Dixon Street, Hamilton					1	1			
TRO's		1					1		
Hamilton College					1	1			
St Elizabeths ~ one way		1					1		
Kirkland Park, Starthaven					1	1			
Footpath at Strathaven Academy				1			1		
Cycle Routes									
East Kilbride to Glasgow		1					1		
Lanark to Carstairs Junction	1								1
Anti-skid at Pedstrian crossings									
Wallace Street, Lanark					1	1			
Woodstock Road, Lanark	1							1	
Network Improvements									
Torfoot near Strathaven – new signage	1						1		
Rothesay Street – new signage and road markings	1						1		
Sydes Brae – new directional signage					1	1			
Boghall Road, Carluke – new signs					1	1			
Stonehouse Cross – bollards	1						1		
Station Road, Strathaven – lining works	1						1		
Lower Bourntree Drive, Burnside – signage works	1						1		
Brownside Road, Cambuslang – new signage	1						1		
Cairnwell Avenue – lining works					1	1			
Hamilton Infrastructure traffic modelling					1	1			
HAMILTON CIRCLE STATION		1					1		

M74 EXTENSION		1						1			
SCHOOLS MODERNISATION											
Biggar High School						1	1				
Lanark High School						1	1				
Larkhall Acadamy						1	1				
Strathaven Acadamy						1	1				
Trinity High School						1	1				
Uddingston High School						1	1				
John Ogilvie High school						1	1				
Earnock High School						1	1				
Hamilton Grammar						1	1				
Carluke High School						1	1				
Calderglen High School						1	1				
CANDERSIDE MAINTENANCE DEPOT					1			1			
SPT AND JOINT FUNDED PROJECTS											
Carluke Park and Ride		1						1			
National Cycle Route 74					1			1			
Route Action Plans					1			1			
Bus Infrastructure Improvements					1			1			
Larkhall – Milngavie – bridges snagging works	1										1
TOTALS	39	10	0	0	20	124	124	64	1	1	3

# General Services Capital Programme 2009/10 Non-Build Programme Period 10 Variance Explanations

<u>Project Name</u> <u>Status</u> <u>Variance Explanation</u>

Anti-skid pedestrian crossings

Woodstock Road, Lanark Behind Programmed for early January but delayed due to weather

conditions.